

www.kenspelman.com

kenspelmanbooks@gmail.com tel: 07960 350909

Member of ABA, PBFA, ILAB


Ken Spelman Books Ltd

## Wales, the Wye & the borders

Recent Acquisitions

Catalogue 116

November 2022




## a large-paper copy?


1. WYNDHAM, Henry Penruddocke. A Tour through Monmouthshire and Wales, made in the months of June, and July, 1774. The second edition. *xii*, 214, [2]pp errata., 16 engraved plates after S.H. Grimm. A very handsome, possibly large-paper copy bound in full straight grain red morocco to be retailed by the very up-market firm of W. Lockwood & Co, Duke St, Grosvenor Square. Gilt floral borders, gilt panelled spine, top-edge-gilt, the remainder uncut. Private owner's book-plate.


4to. (330mm x 260mm). Salisbury: printed and sold by E. Easton. 1781.

£495.00

 $\sim$  This is the first edition of the two tours collected together, and their only appearance in this handsome illustrated quarto format, printed locally. The earlier journey first appeared in 1775 under the title *A Gentleman's Tour*, an octavo London edition illustrated with just a frontispiece. It is also the only provincial edition, the others were all printed by J. Evans, as octavo pocket guides more suited to the prospective London tourist.








2. WYNDHAM, Henry Penruddocke. A Tour through Monmouthshire and Wales, made in the months of June, and July, 1774. The second edition. *xii*, 214, [2]pp errata., 16 engraved plates after S.H. Grimm. A near fine copy bound in handsome contemporary mottled calf, gilt banded spine with red morocco label. Very slight crack to the foot of the upper joint.

4to. (305mm x 240mm). Salisbury: printed and sold by E. Easton. 1781.

£360.00



3. TOURS. A Collection of Welch Tours, or a display of the beauties of Wales, selected principally from celebrated histories and popular tours. With occasional observations and remarks. Embellished with fine engravings. [First edition]. v, [3], x, [3], 14-232pp., 3 most attractive sepia aquatint plates by Hassall and Samuel. A very good large uncut and unpressed copy in original boards. Spine a little worn with small loss at foot. Some minor wear to edges and top spine edge. Small piece neatly inserted in blank margin of one leaf. Some very faint offsetting to pages adjacent to plates, and the very odd faint foxing spot, otherwise clean and sound.


12mo. printed for G. Sael, and sold by M. Poole and Son, Chester. 1797.

~An anonymous and attractive collection of first-hand accounts taken from printed as well as unpublished sources, and arranged into seven walking tours for the late 18th century visitor to Wales. This however, unlike Fosbroke's Wye Tour, is no scissors and paste production, and the text flows easily with little hint of its sources. It's main interest lies in the 'private communications', such as this wonderful account of a sunrise viewed from the summit of Mount Snowdon.

"The dawn of day now appeared, and there was something very awful and impressing in the situation... Never shall I forget the horror and the

pleasure I then felt. He appeared to come forth from the ocean in fiery redness, and like a giant to run his course. A pure azure for a few minutes now displayed itself with refulgent beauty. The clouds were forming fast underneath, and the wind being brisk, soon carried them over head: and with such rapidity were they impelled from the great chasm of Llanberis, that they seemed to rise like smoke out of a great furnace." pp.177-178.

John Varley, made a tour to Wales the following year, producing his famous series of sunrise paintings from Welsh mountain summits. Four eighteenth century editions were published, of which this is the first, and scarcest, ESTC recording 9 copies (not in National Library Wales, or Cambridge). Both NUC, and an unpublished bibliography of the engraver John Hassell, confuse this with the much earlier and completely unrelated Collection of Welsh Travels, edited by John Torbuck in 1738.



4. DONOVAN, Edward. Descriptive Excursions through South Wales and Monmouthshire, in the Year 1804, and the four preceding summers. Embellished with thirty-one plates of views, antiquities, &c. Two volumes. xxvii, [1], 404pp; ix, [1], 396pp., 31 hand-coloured engraved plates from the author's own sketches. A very good copy in later 19<sup>th</sup> century half calf, marbled boards, raised bands and dark green morocco labels. Some foxing to the end-papers and paste-downs, very slight foxing to the title-pages, otherwise in good clean state.

8vo. London: printed for the Author. 1805.

£295.00


~ Edward Donovan (1768-1837), was a traveller, like Thomas Pennant, with conchological inclinations and initially at least a large private income. Although little is known of his early life he was able to devote much of his life to writing, illustrating, and collecting. But his efforts produced little financial reward, and he accused the publishers and booksellers of robbing him of his dues - which he calculated at more than £60,000. He died virtually destitute and in obscurity, and there is no known portrait of him. His "Descriptive Excursions..." in search of wildlife and antiquities, contain perhaps the first survey of the insect fauna of South Wales.



5. O'NEILL, Hugh (1784-1824). An original sketchbook of nineteen pencil rural scenes in several English and Welsh counties. All are captioned and the paper is watermarked J. Whatman 1805. Intialled H.O.N. on the front end-paper. Contemporary half calf, marbled boards, in very good condition.

215mm x 290mm. 1805.

~Provenance: Casewick Hall, Lincolnshire, sale of contents 1976 (Lot 413). The hall was the residence of Sir John Trollope.




~ The professional sketches are of Bagley Wood, Machynlleth (bridge), South Hinksey, Hinksey, on the Cherwell, Shropshire, Flint Castle, Flint, Marston, Llanidloes, Hinksey, Salop, Garsington, Denbigh, Beth Gellert, Sommers Town, Salop, Garsington.

Hugh O'Neill was born in Bloomsbury, London in 1784, the son of Jeremiah O'Neill, an architect. He exhibited at the Royal Academy during 1800–04, and was a drawing master at Oxford and Edinburgh, then moved to Bath in 1813. In 1821 he settled in Bristol

and worked almost exclusively thereafter for George Weare Braikenridge, and contributed 441 drawings of scenes from Bristol to his topographical collection. The Braikenridge Collection makes Bristol's early 19th century appearance one of the best documented of any English city. He died in 1824.

He was thought such a competent artist that he was asked by the commissioners of the Oxford Almanack to 'sketch more correctly some parts' of the design for 'The Interior of the Hall at Christ Church'. That original design was by Turner but the Almanack Commissioners considered that his finished watercolour flouted topographical accuracy. The design was finally published under O'Neill's name.



6. [MAVOR, William Fordyce]. A Tour in Wales, and through several Counties of England, including both the Universities, performed in the summer of 1805. First edition. [4], 182, [2]pp index., 2 folding aquatint plates. [bound wth]... Analysis of a New Work of Travels, lately published in London. Travels through Italy, in the years 1804 and 1805; by Augustus von Kotzebue. 94, [2]pp index. A very good copy bound in later half calf, marbled boards, gilt lettered spine.

8vo. for Richard Phillips. 1806. £160.00

~ The conflicting ways of seeing a place met when William Fordyce Mavor arrived at Lampeter in 1805. By this year there were increasing numbers of people coming to Wales for enjoyment, and Mavor's *A Tour of Wales* in some ways marks this change towards the 19<sup>th</sup> century tourist. Mavor, a very 18<sup>th</sup> century traveller, who possessed an interest in the health of the county's population, was not impressed by the dissolute behaviour he found among 'several gentlemen from England on fishing schemes' who drank all night. It marked the end of the 'flood-tide' of the printed journal of the tourist which had been dominant from about 1770; to be followed by the vogue of nineteenth century Guide Book literature.


Vanilunge Fram Roll At a Meeting of the wid Consulter held at the anythe Sun in aborqueening upon Sucretay the 13th day of Noors 1810, pursuant to confinement to Muyh Power Ever being called to the Chair Resul Thomas Swimerton, James asher Gably Thomas Morgen, Brances Chembre Cost The Rec Rich. Docume and the Rour Matthew Montherse, -The Committee alterted to in McOlives Litter realled the generated Committee howing delivered in writing to this Examillie He following Quadions superrutely, The converse Oppouring thereunder were Unevinously wyther who, and you to theen . / P. Question - It he the Gulleven proposing to make a Train Roud from the Missen and Marisoning Cause to in Lanothungel Crocoresy will activist if an increased deliveription for the perspose of continuing the Road to Souther went take the peopler steps for carrying the same Tile carcular as your we the press of Purliament will ullow./-Answer\_ the Committee for the Landshange Freen Wood in awar to the 1st papartion made to them by the General Committee, are the minerally of Opinion not to extend their Undertaking, or to admit of my increased seprosphion, but how no Objection to a distinct stomion of a Rail Road to Acapea, provided It Commence at the extremity of this, and that they are ducers to premote and you failiff to such an Meule Jakon -

7. LLANVIHANGLEL TRAMROAD. A manuscript copy of the proceedings of the committee appointed to discuss questions raised in writing and agree on answers thereto regarding this proposed tram road. It was held on 13<sup>th</sup> November 1810 at the Angel Inn, Abergavenny. A folded folio sheet, written on two sides, with a docket title on the rear panel. The chairman was Hugh Powell, and the other committee members are named.

333mm x 197mm. 1810.

£75.00 + vat

~ The Llanvihangel Railway was an early horse-drawn railway line in Monmouthshire which operated over a 6.25 mile route between the Brecknock and Abergavenny Canal and Llanvihangel Crucorney from 1814 until 1846. The Act of Parliament for the railway received the Royal Assent on 25 May 1811. The line was initially constructed only as far as Blaengavenny and it was 1820 or 1821 before it was extended to Llanvihangel.



8. TRE' MADOC. An attractive hand-bill set within a decorative typographic border. It was published to promote "this quiet town [which] takes its name from its founder, Mr W.A. Madocks, and is situate in a romantic part of Carnarvonshire." It notes hotels, attractions for the English tourist, the sportsman, and for invalids the sea-bathing. At the foot is a table of distances from nearby towns. In fine condition. Unrecorded in Copac. 225mm x 167mm c1820. £120.00 + vat

 $\sim$  Tremadoc (Tremadog) was a planned settlement, founded by William Madocks, who bought the land in 1798. The centre of the town was completed by 1811 and remains substantially unaltered. It was the birthplace of T.E. Lawrence.



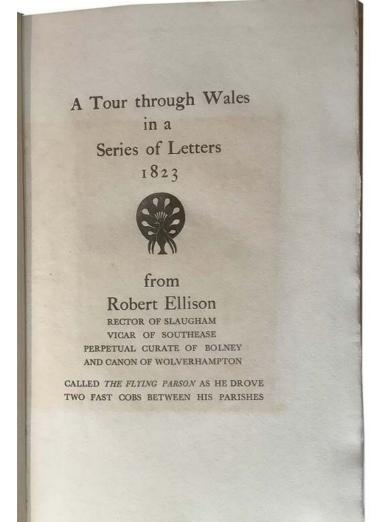
9. HUGHES, Hugh. The Beauties of Cambria; consisting of Sixty Views, in North and South Wales: each view accompanied by a page of letter-press. *Title-page, dedication leaf to Sir Watkins Williams Wynn, Preface leaf, 2ff of subscribers., 60 engraved plates with accompanying leaf of text to each.* Some foxing, mainly to the margins of the pages. A handsome copy bound in full contemporary dark blue calf with blind geometric pattern over the boards, wide gilt foliate borders, and attractive gilt decorated spine with twin dark red morocco labels. With the binder's ticket of W.H. & J. Parker, Bookbinders, Hereford, and the armorial bookplate of Carnons Library.

oblong 4to. Printed for the proprietor, by J. Johnson, Apollo Press. 1823.

£395.00

~ William Henry Parker I, who died in 1834, moved from Ludlow to Hereford in 1784 and set up as a printer in Broad Capuchin Lane (which changed its name in c. 1800 to Church Street). He became bankrupt in 1794 but paid his debts and resumed trading three years later. In addition to being a bookseller, bookbinder and stationer, he ran a subscription library and a chemist's shop. He moved to Broad Street in 1811. One son, William Henry Parker II, took over at Church Street, then joined the other brother, John Parker, at Broad Street in 1816. The two brothers jointly set up the Minerva Press at 4 High Town in 1820. The binders are not recorded in Ramsden.

Hugh Hughes (1790 - 1863), learned wood-engraving and oil-painting in Liverpool, and toured Wales in 1819-21, making sketches. In his Preface he notes that "this volume contains a greater number of Picturesque Views in the Principality, than any hitherto published. Fifty-eight of the drawings were taken on the spot, expressly for this work, since the beginning of 1819, by the hand that engraved the whole of the cuts."



10. ELLISON, Robert. A Tour through Wales in a Series of Letters, 1823. From Robert Ellison, Rector of Slaugham, Vicar of Southease, Perpetual Curate of Bolney, and Canon of Wolverhampton. Called the Flying Parson as he drove two fast cobs between his parishes. [8], 116, [2]pp., tipped-in portrait. A fine clean copy, uncut edges as issued, bound in original cloth. Book-plate on the front-end-paper. Very scarce.

8vo. The Ditchling Press. 1936.

N

## ACCOUNT

OF THE

CONVINCEMENT, EXERCISES, SERVICES,
AND TRAVELS,

OF THAT .

ANCIENT SERVANT

OI

The Nord,

## RICHARD DAVIES:

COMPRISING SOME INFORMATION RELATIVE

TO THE SPREADING OF THE TRUTH IN

NORTH WALES.

THE SIXTH EDITION.

LONDON:

PRINTED FOR AND SOLD BY GEORGE JONES, STOCKPORT:
AND ALSO BY HARVEY AND DARTON, GRACECHURCH STREET, LONDON,

1825.

11. DAVIES, Richard. An Account of the Convincement, Exercises, Services, and Travels, of that ancient servant of the Lord, Richard Davies: comprising some information relative to the spreading of the truth in North Wales. The sixth edition. [4], 138, [2] pp adverts. An uncut copy in original boards, with wear to the backstrip. 12mo. printed for and sold by George Jones, Stockport. 1825. £60.00



12. GASTINEAU, Henry. South Wales Illustrated, in a Series of Views, comprising the picturesque scenery, towns, castles, seats of the nobility & gentry, antiquities &c. Engraved on steel from original drawings by Henry Gastineau. Accompanied by historical and topographical descriptions. Engraved title and 64 engraved plates on 32 pages, with accompanying text. A very good copy in near contemporary dark blue half calf, dark green pebble grain cloth boards. Elegant gilt decorated spine. Some foxing to the tissueguards but the plates are clean. Armorial bookplate of Ralph Fisher, Liverpool.


4to. Jones and Co. c1830. £120.00

~ This copy seems to have been bound up with just a selection of the engravings from the fully published work. Sixty from South Wales, and the final four Montgomery plates from North Wales.



I had			
100 g ave	atoured of	A	-
280 2000, 20	25 - Mrs Formes		-
125	de de la como de	Sarah Mengan	
afent_			1
Och.	By Bush heis	(Sel intrody no too!	350 00
1827	Land blee by motion	(201, whose protect the the grant of the state of the sta	135.
august	Police hat at arty	an willy be money it is	hor Sille -
Suly lord	Maid but 16: 4	10. When he she we	B week
wel 1029	Jo 9/3 The hely the	the the fighty	11
sistent 1029	Part The Pl	The Bolley	1100 121
Death long	AND DESCRIPTION OF THE PARTY OF THE PARTY.	C CK Trasserges Mars	V 10 10 10
Mank 1029		Carlotte Strate Strate Contract Contract	2/4
	The free to me had	Pentinger due from	111 - 0/13
e8000 1029	Paid £23 1 200	In due from not Lay	23 6 4 1
- Copil 1024		" the glit of standing	10 000 1
Munch 1831		on D' due from the fo	My " I weeks.
1000	6 1 - 1		
	deal Correced by the	Willehor D.S. which	15 M/4/-14
o of: 1830	Part the Green	Climbia Surgeon Bu	the se in
monek 103	Holl - Bullet - 576.	at at £1.0.0 p bester	016 11
Jun 1 18	to the Al Matter or	leto for the	M. 14 - V
W. O. I some	203' len 2 thi Sugar	1/2 0° 0 / Jugar 118	7 / 5
	of Candle the Bol of	leffet por Lorain	3-3/
tich her ton	- 1/2 dal mest - B	mo A	The second secon
ALL CAPERIONS	1. Cut of Polalocs	South	· 1. 62
	In the of tak at		· 4. ho
			-2-1 8.
	1 Fred	Ask	. / 20
	man of the follow		
35	No Garden Seeds	59	- 2 10
	23 of Fra 1/2 18 1/2 9		- 2 .0
	23 9 Jen 1 1 1 19		0 2 . 69
	23° of Francis ( 12° 42° 9 13° Toolh -	Albur 50	· 2 · 67
	23 of Francis 18 19 9 18 y Cash	Alban 80	0 2 . 69
alai:	23° of Sea of the strong 18 y Coolle - 1 y Sea of Sea of	Thomas 30	0 2 . 69
april	23 d Jen of the stry 18 y Calle - I was see Jessend 1 I was see Jestender	Villan 50	0 2 . 69
april	23 d Jen of the stry 18 y Calle - I was see Jessend 1 I was see Jestender	Villan 50	0 2 . 69
april	23 of Sen of the stry  18 y Calle -  Local for a fine of  Local for the last  Local for Sending  Local for S	Album So	2 2 64 2 2 - 1 2 3 - 2 2 4 2 2
april	23 of Sea of the stry  18 y Cash -  - Season of Selection of  2 and 10 of Season of  2 and 10 of Season of  2 and 10 of Season of  3 and 10 of  4 and 10	Album So	2 2 64 2 2 - 2 3 2 - 2 3 2 2 2 4 3 2 2 4 3 2
april	23 of Sen of the stry  18 y Calle -  Local for a fine of  Local for the last  Local for Sending  Local for S	Victim 50 Agina 22 Agina ang sag Agina ang sag Agina ang sag Agina ang sag	2 2 by
apri	23 of Sea of the stry  18 y Cash -  - Season of Selection of  2 and 10 of Season of  2 and 10 of Season of  2 and 10 of Season of  3 and 10 of  4 and 10	Victim 50 Agina 22 Agina ang sag Agina ang sag Agina ang sag Agina ang sag	2 2 64 2 2 - 2 3 2 - 2 3 2 2 2 4 3 2 2 4 5 2

- 13. MORGAN, Sarah. A three page handwritten account, with docket title panel on the reverse, from Mrs Lewis, to Sarah Morgan. It records transactions from April 1825 March 1832, totalling £492.00. Old fold marks, some with slight edge tears, and with pencil notes to the accounts clarifying some entries. 335mm x 210mm. 1832. £45.00 + vat
  - ~ Ironmonger (Mr Edmunds), rent on the Glebe of Llandeilo, butcher (Thomas Morgan), rent on Pentwyn surgeon (Mr Morgan), sugar, tobacco, garden seeds, weaver (Lewis Lewis), rent on Castell Back, bushels of wheat, shoulder of mutton, etc.



14. LLANELIAN BAPTIST CHAPEL, Denbighshire, 1834-1891. A group of five vellum documents including a 'bargain, sale, and assignment' of the land on which is built the Chapel, Meeting House and Dwelling House, situated on the high road from Llanelian to Colwyn, assigned by John Griffiths of Llandudno, Baptist Preacher to the Trustees of the Chapel, who are all named with their place of residence and occupation. This document is dated 10th December 1834 and is signed by Griffiths and 21Trustees. The other documents relate to extensions, &c. of the Lease, those of 1873 and 1891 signed by all the Trustees, the latter with an inset coloured plan of the site. This Welsh Baptist Chapel was built in 1831.


ascent Snowdon May 26 1834 the Castle, and after taking a walk sound it, I set out for Snowdon, enquiring of a man which which was the road to Snowdown hill, he did not understand me, but the mornor I pronounced withfa, he pointed out the direction I must take Passing a country church, I enquired of a man who was working on the road, what was the name of the Church he answered "Dimsacrenach" I did not Know the maning of the word than, but thought it was the name of the church or Village. Os & approached the foot of Inoundar, there was a pool of water on my night which a man of whom Denguined told me was called quethin pool, by the road side was a public house, on the signers an entimation that quite for Enouden could be had . When I had poplad beyond the head of the pool I turned of the road and shortly began to ascend the slope of the mountain; the day was besutife there was a clear sky but rather windy, increasing as I. assended. I took the pracoution of tying a string to my hat last it should be blown of, this was necessary for once on approaching the summer of a sidge a volent gust of wind three me on my kneed. On approvolving the summit I found I had a narrow page to gower with

15. SNOWDON. A four page detailed account of a solo ascent of Snowdon on 26 May 1834 by 'A factory lad of Lancashire'. It is written on the single side of each of the four leaves, and the final reverse page has a note which reads, 'J Owens account of his ascent of Snowdon 26/5/1834 sent to E C A (date?)'. This account appears to be contemporary, and unpublished.

230mm x 180mm. c1834.

£220.00 + vat

"The view was splendid, far beyond what I had anticipated. I never felt what solitude was before, I seemed as if I was lifted up above the world and alone, and wished for nothing so much as some one to impart my astonishment and admiration." He goes into a water pool "which I had observed from the summit and from that height they looked as if I could have leaped across them, but here they were tolerably large sheets of water and so pure that I could stand up to my neck in the water & count the small pebbles at my feet; indeed a person who had never been out of Lancashire could form no idea of the water in these mountain hollows... I could have fancied that I was hovering over the bottomless, where there was nothing but blackness and darkness for ever, this combined with the wild solitude of the place made hasten to the bank as if I was about to be swalled up by some terrible gulph."




16. ROSCOE, Thomas. Wanderings and Excursions in North Wales. With fifty-one engravings, from drawings by Cattermole, Cox, Creswick, &c. [12], 261, [1], [2]pp index., engraved title-page, frontispiece, vignettes on 'list of plates', and 'contents' pages, and 47 plates. A very handsome copy bound in full contemporary dark green diced calf, gilt borders, ornate gilt panelled spine with red morocco label. Gilt dentelles and all-edges-gilt. Some light foxing to the plates, and the shadow of a pressed leaf between two preliminary blank pages.

8vo. C. Tilt, Simpkin & Co. [1836].

~ Partly written by Louisa A. Twamley, afterwards Mrs. Meredith. An engraved map was added to later editions and announced on the title-page, but is not required in the first edition.






[SIMPSON, W.T.] Simpson's Account of the Town and Vale of Llangollen, including in a circuit of about seven miles, those objects most worthy of the notice of persons visiting that romantic and interesting neighbourhood. Second edition. [4], 194, [2]pp., attractive lithograph frontispiece. A good clean copy bound in original dark green linen with paper spine label. Some slight marking and rubbing to the cloth, but in good original state. Contemporary ownership name on the end-paper of Mrs J.S. Wright, Marlow. 8vo. [Printed by W. Wood, Birmingham, for] Whittaker & Co. 1837.

£120.00

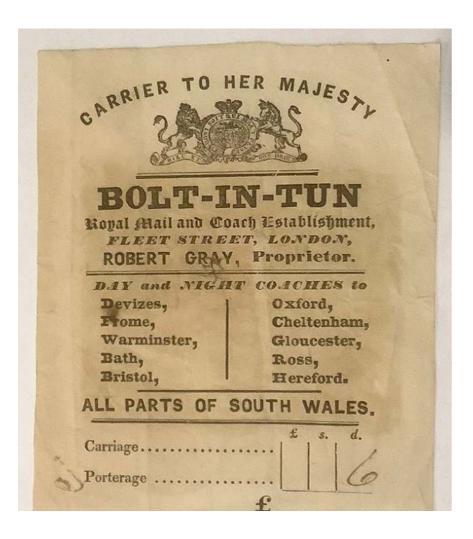
~ The Vale of Llangollen was a favourite starting point for many tours to Wales, and its combination of ideal picturesque elements led the young Turner on his arrival in 1792 to describe it as "a complete romantic landscape". The first edition of this work, issued anonymously and without illustration in 1827, was dedicated to the Ladies of Llangollen, who had eloped from Ireland in 1778 and lived together in close romantic friendship in Wales for more than fifty years.




18. [LOUIS, Mark Luke.] A Sketch of some parts of the County of Carnarvon. By M.L.L. *32pp*. A very good copy, uncut in original printed green wrappers. Some slight browning to the edges, small mark to upper wrapper, and with the name Llew. Owen at the head of the title-page. Scarce.

12mo. Venedocian-Press: Llanrwst; printed by J[ohn] Jones for Owen Jones. 1837. £65.00

 $\sim$  The ingenious John Jones (1786-1865), made his own presses and type, and named his business the Venedocian Press. Venedocian (Gwyndodig in Welsh) was used as an adjective for a person or object belonging to North Wales. He published more than 200 books between 1825 and 1865. They included tiny hymn books measuring 45mm by 25mm. Given to children, these were the smallest books ever published in Welsh.



- 19. BOLT-IN-TUN, Royal Mail and Coach Establishment, Fleet Street, London, Robert Gray, Proprietor. Day and Night Coaches to Devizes, Frome, Warminster, Bath, Bristol, Oxford, Cheltenham, Gloucester, Ross, Hereford, all parts of South Wales. A 6d ticket for porterage, Thomas Poynter, John White, porters. November 1838. Small spike mark. 120mm x 95mm. 1838. £50.00 + vat
  - ~ The earliest tavern in Fleet Street was The Bolt-in-Tun (the pub sign outside signalling the name with an image of a lightning bolt stuck through a barrel) which, having been built from tough, flame-proof stones belonging to the former monastery, managed to survive the 1666 Great Fire of London intact. It became a popular coaching tavern for those travelling between London and the West Country. The inn has now changed name, however, a reminder of the previous name can still be found across the road a small alley called 'Bolt Court'.



20. PENRICE, Thomas. The statement of Thomas Penrice of Kilvrough House in the County of Glamorgan respecting the treatment he has received from the Woods & Forests, December 1839. Conjoined folio sheet, 3 pages, final page blank except for docket title. Original folds, and in very good condition. 320mm x 200mm. 1839.

together with...

A copy of Part of the Survey of the Manor of Millwood sent to Thomas Penrice of Kilvrough House by Mr Tennant of Cadoxton agent to Earl Jersey.

This relates to a dispute with the Commissioners of Woods and Forests, regarding land in the Manor of Millwood which he had purchased in 1829. The transaction required that he pay the back rents due from Earl Jersey, in order to gain the conveyance of the land, and for which he was assured settlement. The Earl has appeared to default and he requests the Commissioners to assist in obtaining the outstanding amounts.


Kilvrough House was built for Rowland Dawkin, a member of the Gower family, in 1585. In 1820, Major Thomas Penrice of Great Yarmouth acquired the manor: in June 1831 he was ordered by the Marquess of Bute, Lord Lieutenant of Glamorgan, to tackle civil unrest associated with the Reform Bill. To his huge embarrassment, Penrice and his Yeomanry troops were disarmed by a large mob of rioters and, following an official inquiry, the local Yeomanry unit was re-organised by the Government. The house passed to Penrice's nephew and, through the nephew's daughter, to the Lyons family.



21. LLANDAGO on the Wye. An attractive, large and very competent original sepia wash drawing. On board, and with traces of mounting on the reverse. Unsigned, and titled in pencil on the reverse.

210mm x 350mm. c1840.

~ Llandogo is a small village in Monmouthshire, south Wales, between Monmouth and Chepstow in the lower reaches of the Wye Valley, two miles north of Tintern. It is set on a steep hillside overlooking the River Wye and across into the Forest of Dean.




22. HAY RAILWAY. A four page folio auction catalogue issued by the auctioneer Thomas Cook of Hereford, 8<sup>th</sup> August 1843. It includes 'a very superior residence in the town of Hay', as well as 'a large range of buildings, in the town of Hay, erected for a Smith's forge', and '24 shares in the Hay Railway'. Original folds, but in very good clean condition.

folio. F. and A. Merrick, printers, High Street, Hereford. 1843.

£40.00 + vat


~ The auction was 'by order of the trustees for sale of James Spencer Esquire.' James Spencer was for many years Secretary of the Hay Tramway and Clerk to the trustees of the Gwynn Almshouses, but he ran into financial difficulties and spent the last years of his life in Hereford gaol.



23. HARWOOD, J. Harwood's Illustrations. Wales. Five fine engraved plates. A very good copy in bright original decorative gilt and blue paper card covers, blue linen spine. Yellow printed bookseller's ticket o the inner front cover, for J. Cox, Aberystwyth.

128mm x 216mm. J. Cox, Printer and Stationer. Aberystwyth. [1844].

~ The plates depict the Marine Terrace Aberystwyth, Devil's Bridge, Falls at Devil's Bridge, Castle, and Aberystwyth from Craiglas.



24. SOUTH WALES RAILWAY. A four page document sent, by W.O. and W. Hunt, to relevant landowners informing them of a proposed alteration to the line of the South Wales Railway which will affect their lands, and require their consent. There is a double page 'schedule' form, noting by hand their names, The Dean and Chapter of Gloucester, and the Severn Navigation Company. Docket title on the rear page. Very good condition, light original fold lines.

folio. 1st December 1845.

~ The South Wales Railway was proposed in 1844, encouraged by the Great Western Railway; it was to run from Standish, south-east of Gloucester, to South Wales. There would have been a bridge across the Severn at Fretherne. However it was argued by opponents that this would impede shipping intending to reach Bullo Pill, and to avoid the opposition the promoters of the South Wales Railway agreed to purchase the Forest of Dean Railway for £30,000 and improve it, providing a new branch line to the Severn at Brimspill.

In the event, for unconnected reasons the South Wales Railway Act of 1845 authorised only the section westward from Chepstow, and the crossing of the Severn was omitted. The changes noted in this present document is for an extension from Chepstow to Gloucester, and a branch railway to within the Forest of Dean. The South Wales Railway proprietors had confirmed on 31 October 1845 the agreement for conditional purchase of the Forest of Dean Railway.

Depot of the balus and comprovation of Slowers and Land to  Jata Day by the trenfert Degratering thereford Radios Company  from Partificate to advergate song thereford Radios Company  from Partification of accordance of the American Service  In the original trees and Shu Phillips  1. 11 100  Several Idale C. 100  From January 18 150  January 18 150		-				
Janes Sand Compression 18 10 0  Jenate 18 10 0  Jenate 18 10 0  Jenate 18 10 0						
Janes Sand Compression Assessment of Street Rankers Company from Partition of Assessment of Street S	13.00					
James Confration 1 100  Jeans Claimed by the respective of account of held account of the standard of 150  A the String Phillips and Sha Phillips  Jin and Claimed 98 150  Jeans Comparation 200 Jeans to Comparation 1200  Jeans Comparation 200 Claimed 1000  Jeans Comparation 1000  Jeans Jale 1000  Jeans Jeans Jale 1000  Jeans Jea	alleport of the Value will	Competen	valion of rouses and Land to			
James Confration 1 100  Jeans Claimed by the respective of account of held account of the standard of 150  A the String Phillips and Sha Phillips  Jin and Claimed 98 150  Jeans Comparation 200 Jeans to Comparation 1200  Jeans Comparation 200 Claimed 1000  Jeans Comparation 1000  Jeans Jale 1000  Jeans Jeans Jale 1000  Jeans Jea	1. 1 Bu but the mention	Adens	scario Hereland Radioan Company			
Claimed by the respective observance of  In thoris Sayer Nation  In the String Philips and I shallift  It II The Claimed Of 15 0  Chamber I date on printing the property of the of  Senants compression on the printing of the of  Senants Compression II to o  Senants compression						
Claimed by the respective observance of  In thoris Sayer Nation  In the String Philips and I shallift  It II The Claimed Of 15 0  Chamber I date on printing the property of the of  Senants compression on the printing of the of  Senants Compression II to o  Senants compression	him Portifical to abergar very together with the Sumo					
A Strong Sugar Walt - Land classical by factories and the Strong						
Report of the State of the Stat	comed upone unper	races ac	and one got			
Report of the State of the Stat	70 /					
Report of the State of the Stat	_ M morris Jayees Vac	4.	Lund claimed by law owned.			
Simple of the second of the se						
Simple of the second of the se	81 010		1 68011			
Simple of the second of the se	ant cong melaps	o and	ome necessor			
Jenanto compressation 200 Chames 1000 0  A levelle and paid his medianes 1000 0  Jenanto Copper 1000 Chames 1000 0  Jenanto Copper 1000 0  Jenanto Compressation 11 ho 0  Jenanto Compress	1.1.11	37 100	Claused 99 150			
Jenanto compressation 200 Chames 1000 0  A levelle and paid his medianes 1000 0  Jenanto Copper 1000 Chames 1000 0  Jenanto Copper 1000 0  Jenanto Compressation 11 ho 0  Jenanto Compress	dinter	31.10.0	and the second second second			
Jenanto compressation 200 Chames 1000 0  A levelle and paid his medianes 1000 0  Jenanto Copper 1000 Chames 1000 0  Jenanto Copper 1000 0  Jenanto Compressation 11 ho 0  Jenanto Compress	Oliverance totale	12.10 0	The state of the s			
Jenanto compressation 200 Chames 1000 0  A levelle and paid his medianes 1000 0  Jenanto Copper 1000 Chames 1000 0  Jenanto Copper 1000 0  Jenanto Compressation 11 ho 0  Jenanto Compress		Pr. 10.0				
Legelle and paid by the of the	Denante compensation	2.0.0	Sugarto Complensation 1000			
Jonato Compression 11 to 0  Jonato Compression 11 to 0  Jonato Compression 11 to 0  Legal dented Mynor for 500 20  Reserved James Ja						
Justo a Copied Some Son Samuel Son so See as a see so	request and f	and day	m Guney-			
Justo a Copied Some Son Samuel Son so See as a see so	Mayor	W 20 1	98 15 0			
Justo a Copied Some Son Samuel Son so See as a see so	- In an	1	10 . 0 . 0			
Jonate & Copper - 1500 0 Claimed 500 0 0  Second Survey Sult - 18 ho o the book of the boo	2	man 1	Mark .			
Jonate & Copper - 1500 0 Claimed 500 0 0  Second Survey Sult - 18 ho o the book of the boo		100 20				
Sent comparation 1500 States Clause 1710 0  Jenate comparation 1500 Claused 77150  Jenate comparation 1500 States Clause 17150  Jenate comparation 1500 States Clause 17150  Jenate comparation 1500 States Clause 17150  Jenate comparation 1500 O States Clause 17150  Jenate 1500 O O O Jenate 1500 O O O Jenate 1500 O O O O O O O O O O O O O O O O O O	North					
Severance I Sale - 18 ho of Severance I Sale of Severance of Severanc		353 00	Chamisa Son a o			
Jonath Compression 11 to 0  See ants compression 11 to 0  (Agreed enth Brigade for 500 20  Returney Sunat comp.  10 3  John Level Claimed 19 8 5  Josephin Star 1975 0  Josephin Star 1975 0  Jenete compression 15 0 0 Jenate claims 17 10 0  Agreed compression 15 0 0 0  Jenate 15 0 0 0  Jenate 15 0 0 0	Timber & Coppel -	125 0.0	N. O. C.			
Jes and compression. 11. 16.0  Agreed county In Jane for 500 and  Between french comp.  1 3 6  John Level  Joseph Claimed	Severance I Salt	88-10-0	A CONTRACTOR OF THE PARTY OF TH			
Jenants Compression. 11 160  Degree denth M Gate for 500 20  Releven of Finanti comp. "  10 3. Lohn Level Claimed - 79 8 6  Jenants compression - 15 00 Jenants Claimed M 10 0  Green of Street Claimed Market Claimed M	The state of the s					
Lohn Level Company of State Clause 100 0 0 0 0 0 0 0 0 0 0 0 0 0 0 0 0 0	To water Conditionation.					
Secret John Level 100 100 100 100 100 100 100 100 100 10			+ 04			
John Land - 79.8 & John Lamed - 79.8 & Joseph Lamed - 79.8 & Joseph Long Love of State Clause 4 100 agreed constraintly 4 200 agreed constraintly 4 200 agreed at January 560 0 0	agreedenth	magas				
John Level Claimed _ 579.8 & Jensels change of Claimed _ 579.8 & Jensels compensation _ 500 Jensels claimed _ 7100 agreed compensationary typochage at devicement _ 550 0 0	Bellevery J.	wants co	· ·			
John Level Joseph Joseph - 79 8 6  Several Late 1915 o Claimed - 79 8 6  Several Company there - 15 0 0 January Claime 19 10 0  Several company there - 15 0 0 January at January 550 0 0  January 550 0 0			and a			
Jeneste compensation 500 Jeneste clause 14 100 0	*	1100	mark comments			
Jeneste compensation 500 Jeneste clause 14 100  Granto compensation 500 Jeneste clause 14 100  Granto compensations 4 200 days at  Jeneste 550 0 0	Loh	1 2				
Jeneste compensation 500 Jeneste clause 14 100  Granto compensation 500 Jeneste clause 14 100  Granto compensations 4 200 days at  Jeneste 550 0 0		1	10			
Jeneste compensation 500 Jeneste clause 14 100  Granto compensation 500 Jeneste clause 14 100  Granto compensations 4 200 days at  Jeneste 550 0 0	4-3-6. 160					
Jeneto compris tion 15 0 0 Jeneto clause 17 10 0  Agreed constrainty 47 Trans at  Sonoto 15 000	Of the party of the same	Jun .				
Jenesto compresention 15 00 o Jenesto Clause 17 10 0  agreed constituency by Indage at  Lincolner 560 0 0	Long Barteling	60.0.0	10 No.			
Squad constimates to may at		547 15 0				
Squad constimates to may at		1	7.			
Squad constimates to may at	Thento complete tern -	15-0-0	Juanto Chaus - 1/100			
Smart 15 000	2.0		The state of the s			
Janut 15 0.0						
F2nart 15 0.0	Lancourse	- 550	0.0			
	Janach -	15	0.0			
( see eventy ) of see sent )						
(Heatenfy) system set)	Janes 20 10 1004 2	30	The state of the s			
	/ see area	Jaguer.	4361			
	1 1 1					

25. NEWPORT, ABERGAVENNY & HEREFORD RAILWAY. Report of the value and compensation of houses and land to be (settled?) by the Newport, Abergavenny & Hereford Railway Company from Pontypool to Abergavenny, together with the sums claimed by the respective landowners.


4 page manuscript, with details of fifteen claims, made by Elizabeth & John Phillips, William Jones, John Lewis, William Hunter Little, James Little, Francis MacDougall, Churchwardens of Llanfair Parish, Rev Thomas Evans, Earl of Abergavenny, Joseph Bailey, Harriet Walters, Thomas Rees, & Catherine Evans. Original folds, in good condition.

320mm x 205mm. c1847.

£65.00 + vat

~ The Newport, Abergavenny and Hereford Railway was incorporated on 3 August 1846. It had been proposed to build the line to Newport, but the Monmouthshire Railway and Canal Company had been authorised in 1845 to build its Newport and Pontypool line, and Parliament declined to authorise a duplicate route. In May 1851 the engineer Charles Liddell had been appointed to supervise the construction, and by March 1852 construction work was in progress on the ground. It was built by the Monmouthshire Railway and Canal Company, and opened on 30 June 1852. Preferential shares in the company were offered to landowners on the line.

Gwent Archives record a number of documents relating to the railway, and subsequent objections to the line's extension.




26. HICKLIN, John. Excursions in North Wales: a complete guide to the tourist through that romantic country: containing descriptions of its picturesque beauties, historical antiquities, and modern wonders. First edition. *ix*, [i], 208pp., frontispiece and 3 engraved plates. A good copy in original blind and gilt stamped cloth, the front board bearing a gilt view of the Britannia Tunnel Bridge, Chester and Holyhead Railway. Slight wear to the foot of the spine, upper corner of the front cover faded, and a little foxing to the plates. Early name of H.Harford, Bath at the head of the title-page.

12mo. Whittaker and Co. 1848.

27. HICKLIN, John. Excursions in North Wales: a complete guide to the tourist through that romantic country: containing descriptions of its picturesque beauties, historical antiquities, and modern wonders. Fifth thousand. *ix*, [1], 228pp., frontispiece, 3 engraved plates, and coloured folding map. A very good clean copy in the original blind stamped green ribbed cloth, with large gilt illustration of the Britannia Tunnel Bridge on the upper board.

12mo. Whittaker and Co. 1850. £95.00





28. LLANWRST BRIDGE. A small mid 19<sup>th</sup> century watercolour, painted on card within a decorative embossed frame. Titled on the reverse, and with evidence of corner mounting.


76mm x 114mm. c1850.

£40.00 + vat


~ Pont Fawr (Llanrwst Bridge) spans the River Conwy, and its design is attributed to Inigo Jones.

29. PORT MADOC, Carnarvonshire. An original small sized 'pictorial' envelope with a fine engraved vignette of Port Madoc on the rear flap. Engraved by Newman. In fine unused condition. A scarce 'tourist' memento. 65mm x 115mm. [Newman & Co, London. c1850]. £30.00






30. CONWAY CASTLE. Pughe, David William. An Historical Sketch of Conway Castle and its Environs: with a description of the tubular and suspension bridges. Second edition, revised and enlarged. 60, [2]pp adverts., engraved frontispiece, and one plate. A good copy in original 'tartan' style printed wrappers, with paper label on the upper cover. Backstrip a little worn, and some slight foxing. 12mo. Carnarvon: printed and published by H. Humphreys, Castle Square. [1851]. £60.00




31. KIDWELLY. Clark, George T. A Description and History of the Castles of Kidwelly and Caerphilly, and of Castell Coch. [2], 32, 68, 13, [1]p., 9 plates and plans (one double-page). A near fine copy in original blind stamped and gilt lettered cloth, lemon yellow end-papers. 8vo. W. Pickering. 1852.

~ First published in 1851, this edition is enlarged to include Castell Coch. Scarce, BL, and National Museum of Wales only on Copac.



32. CLOUGH, M.B. Scenes and Stories Little Known. Chiefly in North Wales. [6], 92pp., frontispiece and one plate. A very good copy in original gilt lettered dark blue blind stamped cloth. Slight rubbing to the extremities. Inscribed from the publisher Mr Pring to Rev. Davies on the front-end-paper, and dated August 27<sup>th</sup> [18]68. Scarce. 12mo. Mold: Pring & Price. 1861.


~ The fourteen tales include: The Goblin Well. Dream of Rhos es Mor, Legend of Borth Sands, Vengeance of the Skull, Green Island of the Blessed, & The Legend of Llys Ellys. Profits from the sale of the book went to the Repairing Fund for the Bistre Church.



33. HALL, Samuel Carter, and Anna Maria. The Book of South Wales, the Wye, and the Coast. First edition. *xi*, [1], 512pp., half-title., title-page vignette, engraved map, and over 150 wood-engraved vignettes and text illustrations after Harding, Hulme, Birket Foster et al., engraved by Dalziel, Heath et al. A very good copy bound in original dark blue blind and gilt stamped cloth, all-edges-gilt. Slight wear to the head and tail of the spine.


small 4to. Arthur Hall, Virtue and Co. 1861.

£95.00



34. WILLIAMS, Thomas. Williams's Complete Guide to Llandudno. The tenth thousand of Llandudno; its History and Natural History. *viii*, 242, [8]pp adverts., folding map and folding plan, 10 plates (including the frontispiece and advert plate), and 15 text illustrations. Original blind and gilt stamped cloth, some fading and a little mottling to the boards. Wear to the inner front board from the removal of a book-plate.

8vo. Llandudno: published by Thomas Williams. [1864].



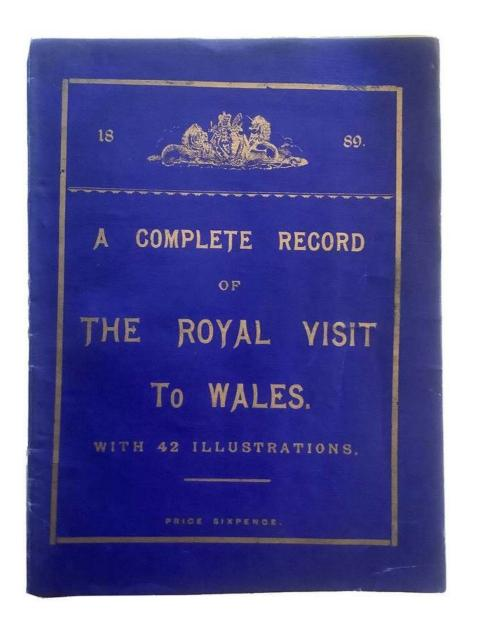
35. BLACK, Adam and Charles. Black's Picturesque Guide to Wales. Sixth edition. Illustrated by maps, charts, and views. *xv*, [1], 433, [1], 112pp adverts., folding maps, and numerous plates. A very good copy in original dark green gilt decorated cloth. 8vo. Edinburgh: Adam and Charles Black. 1876. £35.00



36. SNOWDONIAN SKETCHES. Views of Llanberis, Beddgelert, Capel Curig, Conway, Bettws-y-Coed, &c. A concertina of 8 lithograph views, with adverts on the inner covers. A very good copy in original linen backed red printed covers. One of the adverts is dated 1878. Scarce, unrecorded in WorldCat.

small oblong 4to. Oswestry, Woodall & Venables. c1878.


£120.00



37. ANON. A Complete Record of the Royal Visit to Wales, 1889. (Reprinted from the Oswestry and Border Counties Advertiser of August 28<sup>th</sup>.) With 42 Illustrations. Price Sixpence. *66*, *[2]pp., text illustrations*. A very good copy in original dark blue limp linen cloth, gilt lettered. Very scarce.

small 4to. Simkin, Marshall, and Co. [1889].

£65.00



38. WELSH-AMERICAN TRADE. Notes by George Henry Strick made in America Sept/Nov. 1890. Written out mostly on the way home in 'The Majestic'. This note made May 1935, G.H.S.

Forty eight pages, written on one-side only, and bound in contemporary dark red half morocco, marbled boards. Slight chip to the head and tail of the spine. Label of Pearse & Brown, Swansea.

4to. 260mm x 210mm. 1890.

George Henry Strick (1855-1940), born in Swansea. He was co-owner of Emmett Strick tin-plate works, and also involved in the Blaen-Cae-Gurwen Colliery. In 1895 is recorded as a Justice of the Peace, and one of the principal landowners in Brynamman, 12 miles from Neath. He is also noted as living at Gurnos, just north of Merthyr Tydfil.

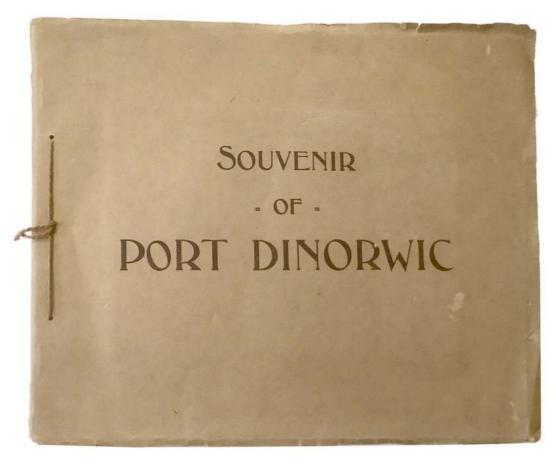
George travelled to America immediately during the period of the implementation of the Tariff Act of October 1890, visiting mines and collieries, taking very detailed notes and observations on American practices, as well as meeting with fellow leading industrialists to gauge the ongoing level of tin-plate exports to America . The tariff, which raised the tax levied on imports from 30% to 70% had a devastating impact on the Welsh tin-plate industry and also resulted in the emigration of many involved in the industry to America, mainly to Philadelphia and Ohio.

He first meets with Mr Willis James and Mr Dodge of Phelps, Dodge & Co., fellow tin-plate manufacturers whose company dominated the export market of tin-plate from the United Kingdom for three-quarters of a century at a time when Wales was the centre of world production. They discuss the new tariff, how it came into place; "Mr Willis James mentioned that his belief was that if the House of Representatives had been polled on tin-plates alone they would not have proposed the extra duty..."

He visits the Warwick Furnace (Pennsylvania), remarking that "the fillers, who however being mostly slaves and Hungarians (as are the majority of the workmen) are more to be relied upon than Americans and Welshmen." Next to the Lebanon Blast Furnace, Altoona Railway Works, the oil wells and natural gas in the Allegheny Valley, Isabella Furnace, Lucy Furnaces, Carbon Iron Co. Works, Birmingham (Alabama, red-ore mines), Bessemer Blast Furnace & Steel Works, Chattanooga Steel Works, South Pittsburgh Blast Furnace, Pulaski (Virginia), estimates of costs of producing pig-iron in the various southern districts visited - Baltimore (met with Mr Parker).

He concludes with general observations on the state of the tin-plate trade with America. Importers expect a lull, and certainly no increase in quantity from Wales, or of any rise in prices, and also notes the differences in wage costs between the two countries.

In April 1891 a new tin-plate works was opened, The Cardonnel Tin-Plate Works at Neath, under the direction of Mr Strick," a gentleman of great practical experience in the tin-plate trade". South Wales Echo, 1891. It comprised of three mills, subsequently increased to four, and production ceased c1934. The works must have been under development before the Tariff, and it is likely that Strick's trip to America was in relation to his involvement with the new venture.




39. PORT DINORWIC. Souvenir of Port Dinorwic. 16 sepia photographic plates mounted on buff paper. Original card covers, titled on the upper wrapper, side stitched with coloured thread. Some very slight edge wear to the covers, and repair to the head of the rear wrapper, but in good clean condition.

228mm x 265mm. c1910.

~ Port Dinorwic, is a village beside the Menai Strait between Bangor and Caernarfon






40. HAWKER, Anne & Elizabeth, of Church Stretton, Shropshire. Five albums of original photographs, each with 24 mounted images. In uniform albums, of varying colours.

160mm x 185mm. c1910.

One records scenes from a motor tour in Wales, each captioned - Conway, Rhuddlan, Beaumaris, Carnarvon, Llanberis, Aberglaslyn, Harlech, Ganllwyd, Bettws-y-Coed, Miner's Bridge, Llangollen, Lake Vyrnwy, Pistyll Rhaiadr Fall. It includes group photographs, their car, hotels, and scenery.

The four other volumes, contain more photographs from this, or other trips, several captioned - Powis Castle, Hawkstone. There are numerous family views, their home, and the local area.




## THE WYE VALLEY


41. GILPIN, William. Observations on the River Wye, and several parts of South Wales, &c. relative chiefly to picturesque beauty; made in the year 1770. Second edition. xvi + 152pp, 17 oval aquatint plates engraved by Francis Jukes. A very good copy in contemporary diced calf, roll tool gilt borders, gilt decorated spine with dark green and black morocco labels. Repairs to the head and tail of the spine and corners. Some marginal offsetting on the title-page, otherwise a clean copy. Armorial book-plate of B.C.A. Prior. 8vo. R. Blamire. 1789.

£180.00

~ The earliest and most famous of all the picturesque tour guide-books, "generally credited with having initiated the vogue for Picturesque tourism in Britain..." Andrews p.86. "The following little work proposes a new object of pursuit; that of not barely examining the face of a country; but examining it by the rules of picturesque beauty: that of not merely describing; but of adapting the description of natural scenery to the principles of artificial landscape..." It was required reading for all subsequent tourists, although not everyone could obtain a copy. Stebbing Shaw, writing in his own Tour to the West of England in 1788 (see item 98), notes "This little work is become so scarce, that I was not able previously to procure a copy; the hints and occasional descriptions of such a companion, were highly desirable, and would have been of infinite assistance..."p.190. Gilpin's guide was still being quoted at length in 1915 in the Great Western Railway's handbook for travellers, The Wye Valley.



42. RITCHIE, Leitch. The Wye and its Associations. A Picturesque Ramble. First edition. *vii*, [1], 211, [1], 12pp adverts., engraved title-page and 11 engraved plates. A very good copy in contemporary blind stamped and gilt lettered dark green cloth. Slight wear to the joints in several places, upper cover slightly creased and the crack evident across the front pastedown. Some scattered foxing. Early name De Lys on the front end paper. 8vo. Longman. 1841.

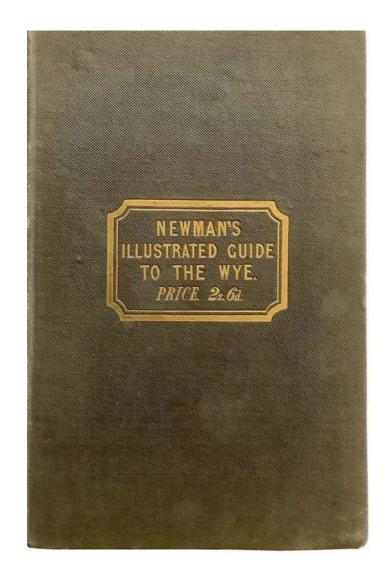


43. [JONES, William Dukes]. Songs of the Wye, and other Poems, by Wioni. First edition. *viii*, 131, [1]p. A near fine copy in original blind and gilt stamped sage green cloth, lemon yellow endpapers. Scarce.

12mo. London: Simpkin, Marshall and Co. 1859.

£75.00


 $\sim$  The attribution of the author's name is from a manuscript note on the fly-leaf of the copy held in the New York Public Library. The work is dedicated to Anne and John Bowyer, who I think were related to William Dukes Jones.




44. NEWMAN, J. The Stranger's Illustrated Guide to Chepstow and its Neighbourhood; with copious notices of Tintern Abbey, Wyndcliff, and the districts of Chepstow, Caldicot, Rhaglan, Monmouth, Goodrich, and Ross. First edition. [2], 52pp., half-title., engraved frontispiece, and 6 engraved plates. A very good copy in original gilt lettered cloth, titled on the upper cover "Newman's Illustrated Guide to the Wye. Price 2s. 6d." Some very slight old waterstaining to the upper edge of some leaves, and covers a little rubbed. Small original paper flaw to one leaf with no loss. Owner's inscription on the front-end-paper. Scarce.

8vo. J. Newman, 30, Budge Row [London]. 1843.

£120.00





45. TINTERN. Thomas, W.H. Tintern and its Vicinity. Second edition, enlarged and greatly improved. *xii*, 171, [1]p., 3 plans (2 folding), and several text woodcuts. A very good clean copy in original blind stamped red cloth, pink end-papers, all-edges-gilt. Scarce. small 8vo. J. Chilcott, Printer, Wine Street, Bristol. [1845]. £95.00



46. FOSBROKE, T.D. The Wye Tour, or Gilpin on the Wye, with picturesque, historical and archaeological additions. A new edition, much enlarged. *vi, xviii, 167, [1]p., engraved frontispiece of Symond's Yat.* A very good copy in contemporary half black calf, marbled boards, end-papers, and edges. Contemporary name of Thos. Berry at the head of the title-page. 12mo. Ross. Printed for and sold by W. Farror. 1822. £125.00

~ Gilpin's Wye Tour disappeared from print after the fifth edition of 1800. He was obviously aware that it no longer met the needs of a new century and interestingly experimented with an un-illustrated pocket edition, but it was left to Fosbroke to rework Gilpin's ideas and descriptions into a form more appropriate to the nineteenth century. It remained in print for twenty three years, five more than Gilpin had managed, and brought the 'picturesque' to a whole new readership in a cheap and compact form.






47. FOSBROKE, T.D. The Wye Tour, or Gilpin on The Wye, with picturesque additions, from Wheatley, Price, &c. and archaeological illustrations. The fourth edition. *vi*, 199, [1]p., engraved frontispiece. A near fine copy in contemporary dark green half calf, marbled boards, ornate gilt decorated spine with red morocco label. Later elegant book-plate.

12mo bound in sixes. Ross. W. Farror. 1826.

£120.00


~ This edition has a dedication to the engraver John Britton, as one who has "exhibited our richest remains of Antiquity in a superb style."



48. FOSBROKE, T.D. The Wye Tour, containing I - An Account of Ross. II - Extracts concerning the Wye, from the "Tour of a German Prince," III - An Account of Goodrich Court. Forming an Appendix to the Author's prior Publication of "Gilpin on the Wye", or "Wye Tour". A new edition with additions. [2], 84pp., engraved frontispiece, and 2 engraved plates. A near fine copy in original linen backed printed boards.


12mo. Ross: printed by and for W. Farror. 1833.

£125.00



49. FOSBROKE, T.D. The Wye Tour, or Gilpin on The Wye, with picturesque additions, from Wheatley, Price, &c. and archaeological illustrations. The fourth edition. vi, 183, [1]p., engraved frontispiece. A near fine copy in original boards, pink paper backstrip with paper label. 12mo bound in sixes. Ross. W. Farror. 1834.

£100.00



50. CHESTER. A very scarce collection of aquatint and soft ground etched views. Hand-numbered 1-11 in the blank top right hand corner, and with the contemporary name John Harrison at the head of the first plate. Several plates are signed in the print "drawn and etched by G[eorge] Batenham, 1815." Original blue-grey sugar paper wrappers, with pink engraved label on the upper cover. Later stitching, and backstrip worn. The plates in very good clean condition.

165mm x 248mm. [Chester, 1818].

~ The Yale Center for British Art record a copy, also with eleven views, and plates dated 1815-1818. The binding also appears to be identical.

£250.00



The South Side of the N. Gate
The Dee Bridge & Mills
The East Gate
The Water Tower
St Brides's Church
St Mary's Church
Runs in the Nuns Gardens
The East Side of the North Gate Bridge
The North side of the North Gate from a drawing by
J. Hunter, taken down in 1809.
The Bridge Gate, Chester, taken down in1781,

engraved from a drawing by Wilkinson.



HEREFORD. Wright, J.P. A Walk through Hereford: or the Stranger's Guide through that ancient and interesting city: being a concise and connected description of every object worthy of notice as it successively engages the attention of the traveller. Including a full and comprehensive account of it's [sic] cathedral, castle, and other public buildings, and a short historical introduction. The whole interspersed with many new particulars. xxvi, [3]-76pp., engraved frontispiece. A very good large uncut copy in original boards, expertly respined. Some foxing to the end-papers and pasted-downs, and a note relating to the Great Flood, dated 1910 on the rear-end-paper.

12mo (bound in sixes). Hereford: printed and sold by Watkins and Wright. 1819.